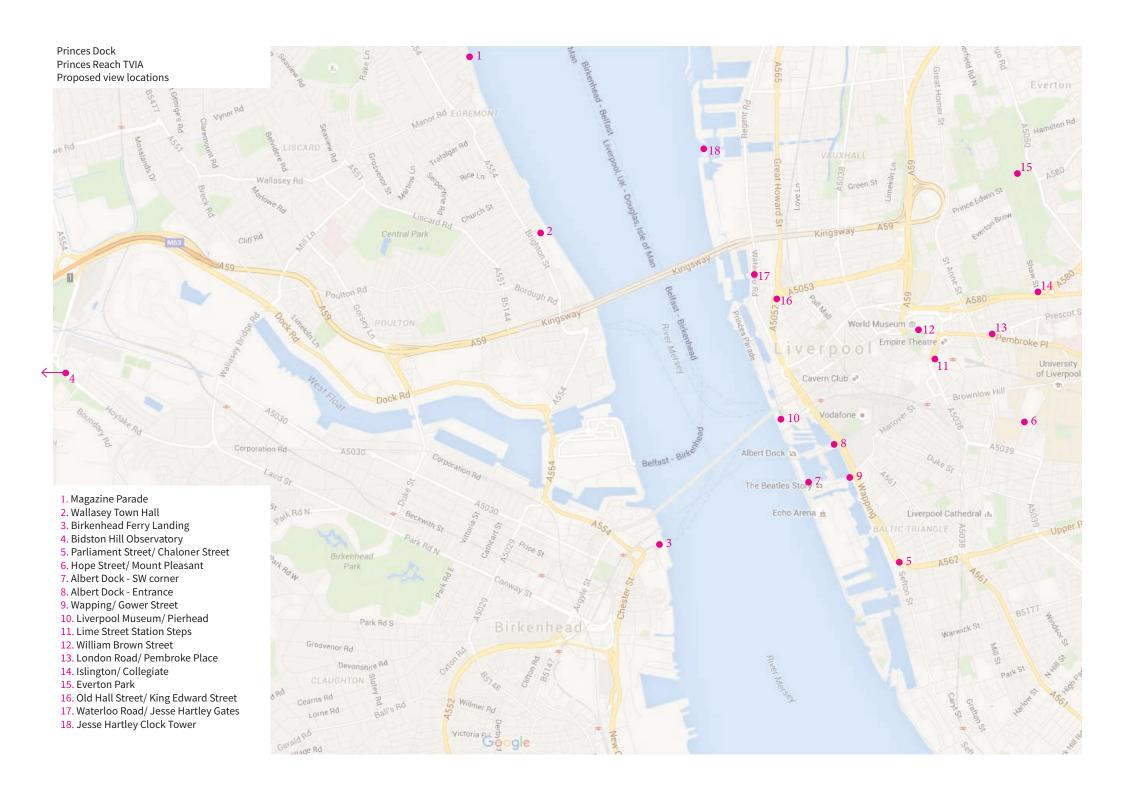


May 2016 PL1575 Princes Reach APPENDIX 4.4 TOWNSCAPE & VISUAL IMPACT ASSESSMENT FIGURES






Princes Reach TVIA View 10: Liverpool Museum/ Pierhead - Existing



Princes Reach TVIA View 10: Liverpool Museum/ Pierhead - Proposed



Princes Reach TVIA View 11: Lime Street Station Steps - Existing



Princes Reach TVIA View 11: Lime Street Station Steps - Proposed



Princes Reach TVIA View 12: William Brown Street - Existing



Princes Reach TVIA View 12: William Brown Street - Proposed



Princes Reach TVIA View 13: London Road/ Pembroke Place - Existing



Princes Reach TVIA View 13: London Road/ Pembroke Place - Proposed



Princes Reach TVIA
View 14: Islington/ Collegiate - Existing




Princes Reach TVIA View 14: Islington/ Collegiate - Proposed




Princes Reach TVIA View 15: Everton Park - Existing




Princes Reach TVIA View 15: Everton Park - Proposed



Princes Reach TVIA
View 16: Old Hall Street/ King Edward Street Looking towards Prince Dock - from end of Great
Howard Street - Existing




Princes Reach TVIA
View 16: Old Hall Street/ King Edward Street Looking towards Prince Dock - from end of Great
Howard Street - Proposed



Princes Reach TVIA
View 17: Waterloo Road/ Jesse Hartley Gates looking towards Princes Dock - Existing



Princes Reach TVIA
View 17: Waterloo Road/ Jesse Hartley Gates looking towards Princes Dock - Proposed



Princes Reach TVIA
View 18: Jesse Hartley Clock Tower - Existing



Princes Reach TVIA View 18: Jesse Hartley Clock Tower - Proposed