

Envirocheck®

LANDMARK INFORMATION GROUP®

Lancashire And Furness

Published 1894

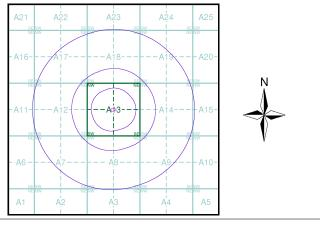
Source map scale - 1:10,560

The historical maps shown were reproduced from maps predominantly held at the scale adopted for England, Wales and Scotland in the 1840's. In 1854 the 1:2,500 scale was adopted for mapping urban areas; these maps were used to update the 1:10,560 maps. The published date given therefore is used to update the 1:10,560 maps. The published date given therefore is often some years later than the surveyed date. Before 1938, all OS maps were based on the Cassini Projection, with independent surveys of a single county or group of counties, giving rise to significant inaccuracies in outlying areas. In the late 1940's, a Provisional Edition was produced, which updated the 1:10,560 mapping from a number of sources. The maps appear unfinished - with all military camps and other strategic sites removed. These maps were initially overprinted with the National Grid. In 1970, the first 1:10,000 maps were produced using the Transverse Mercator Projection. The revision process continued until recently, with new editions appearing every 10 years or so for urban areas.

Map Name(s) and Date(s)

. –	_	_	_	_i	_	_	_	-	-1
1	1065			-		106	SE		
1	1894			ij		189			•
	1:10	560		į		1:1	0,560	0	- 1
1				- !					
1	113N	W		- !		113	NE		
1	1894			,		189	4		- 1
	1:10	560	- i		1:10,560)	- 1		
1				- [

Historical Map - Slice A



Order Details

Order Number: 145523120_1_1 Customer Ref: 10/1004 National Grid Reference: 335080, 389170

Site Area (Ha): Search Buffer (m): 0.21

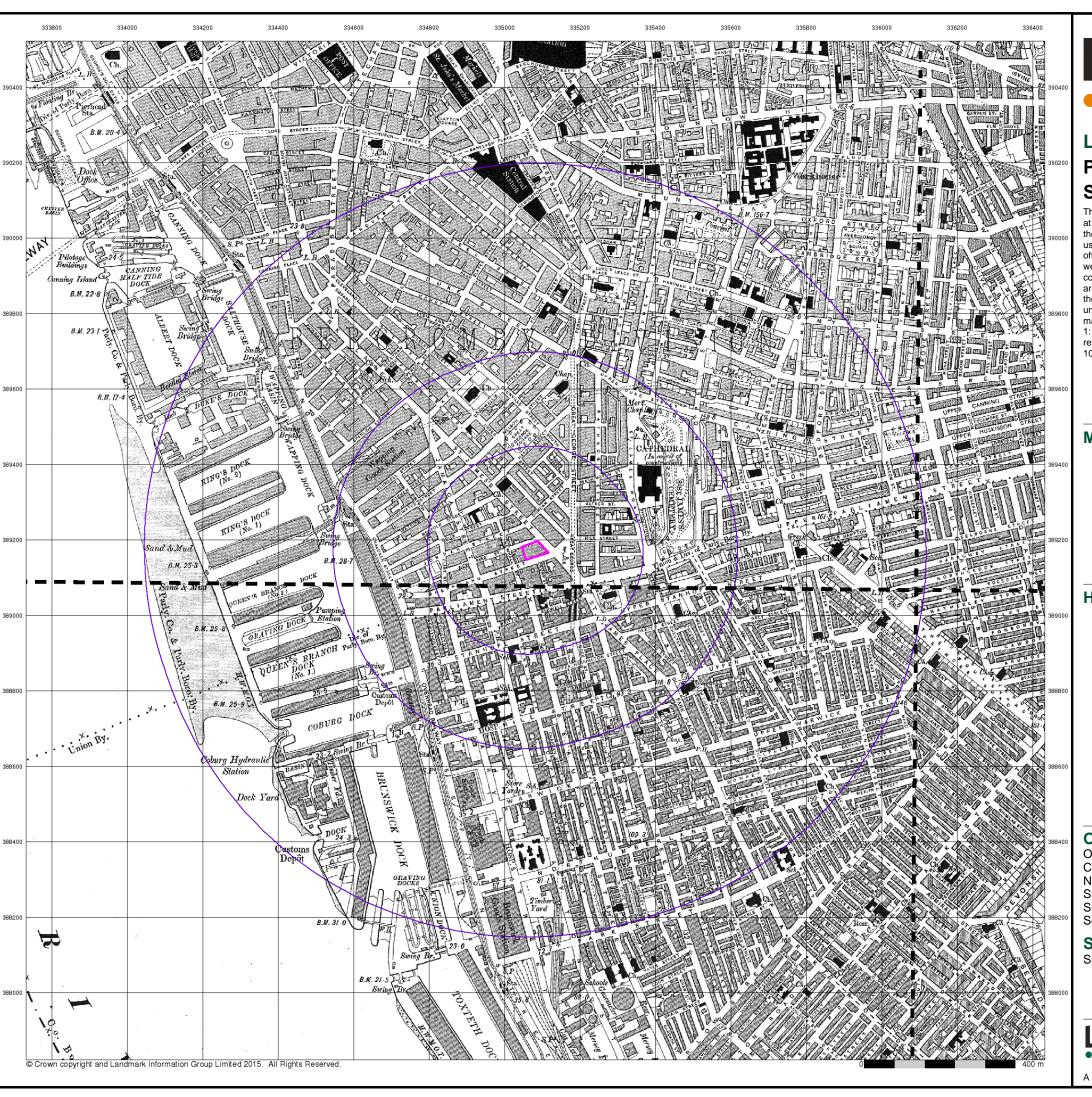
Site Details

Site at, Liverpool, Liverpool

Landmark

0844 844 9952

A Landmark Information Group Service v50.0 08-Nov-2017 Page 5 of 24



Envirocheck®

LANDMARK INFORMATION GROUP®

Lancashire And Furness

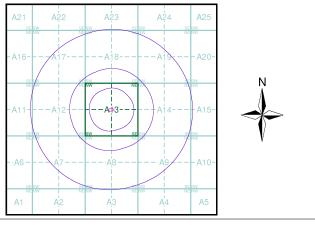
Published 1909 - 1910 Source map scale - 1:10,560

The historical maps shown were reproduced from maps predominantly held at the scale adopted for England, Wales and Scotland in the 1840's. In 1854 the 1:2,500 scale was adopted for mapping urban areas; these maps were used to update the 1:10,560 maps. The published date given therefore is used to update the 1:10,560 maps. The published date given therefore is often some years later than the surveyed date. Before 1938, all OS maps were based on the Cassini Projection, with independent surveys of a single county or group of counties, giving rise to significant inaccuracies in outlying areas. In the late 1940's, a Provisional Edition was produced, which updated the 1:10,560 mapping from a number of sources. The maps appear unfinished - with all military camps and other strategic sites removed. These maps were initially overprinted with the National Grid. In 1970, the first 1:10,000 maps were produced using the Transverse Mercator Projection. The revision process continued until recently, with new editions appearing every 10 years or so for urban areas.

Map Name(s) and Date(s)

			-1
I	106S W	106SE	
	1910	1909	٠
·	1:10,560	1:10,560	- 1
ı			
-			-1
- 1	113NW	113NE	•
	1910	1909	- 1
,	1:10,560	1:10,560	
- 1	· i	'	٠
	i		

Historical Map - Slice A



Order Details

Order Number: 145523120_1_1 Customer Ref: 10/1004 National Grid Reference: 335080, 389170

Site Area (Ha): Search Buffer (m): 0.21

Site Details

Site at, Liverpool, Liverpool

Landmark

0844 844 9952

A Landmark Information Group Service v50.0 08-Nov-2017 Page 7 of 24