

# **Envirocheck**®

LANDMARK INFORMATION GROUP®

# **Large-Scale National Grid Data** Published 1993


### Source map scale - 1:1,250

'Large Scale National Grid Data' superseded SIM cards (Ordnance Survey's 'Survey of Information on Microfilm') in 1992, and continued to be produced until 1999. These maps were the fore-runners of digital mapping and so provide detailed information on houses and roads, but tend to show less topographic features such as vegetation. These maps were produced at both 1:2,500 and 1:1,250 scales.

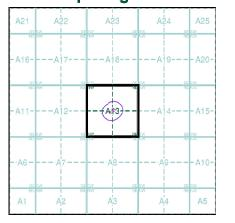
<u>Key</u>

Site Boundary

### Map Name(s) and Date(s)



### **Historical Map - Segment A13**



### Order Details

Order Number: 134329146\_1\_1 Customer Ref: 10/1065 National Grid Reference: 334830, 390070

Site Area (Ha): Search Buffer (m): 0.18

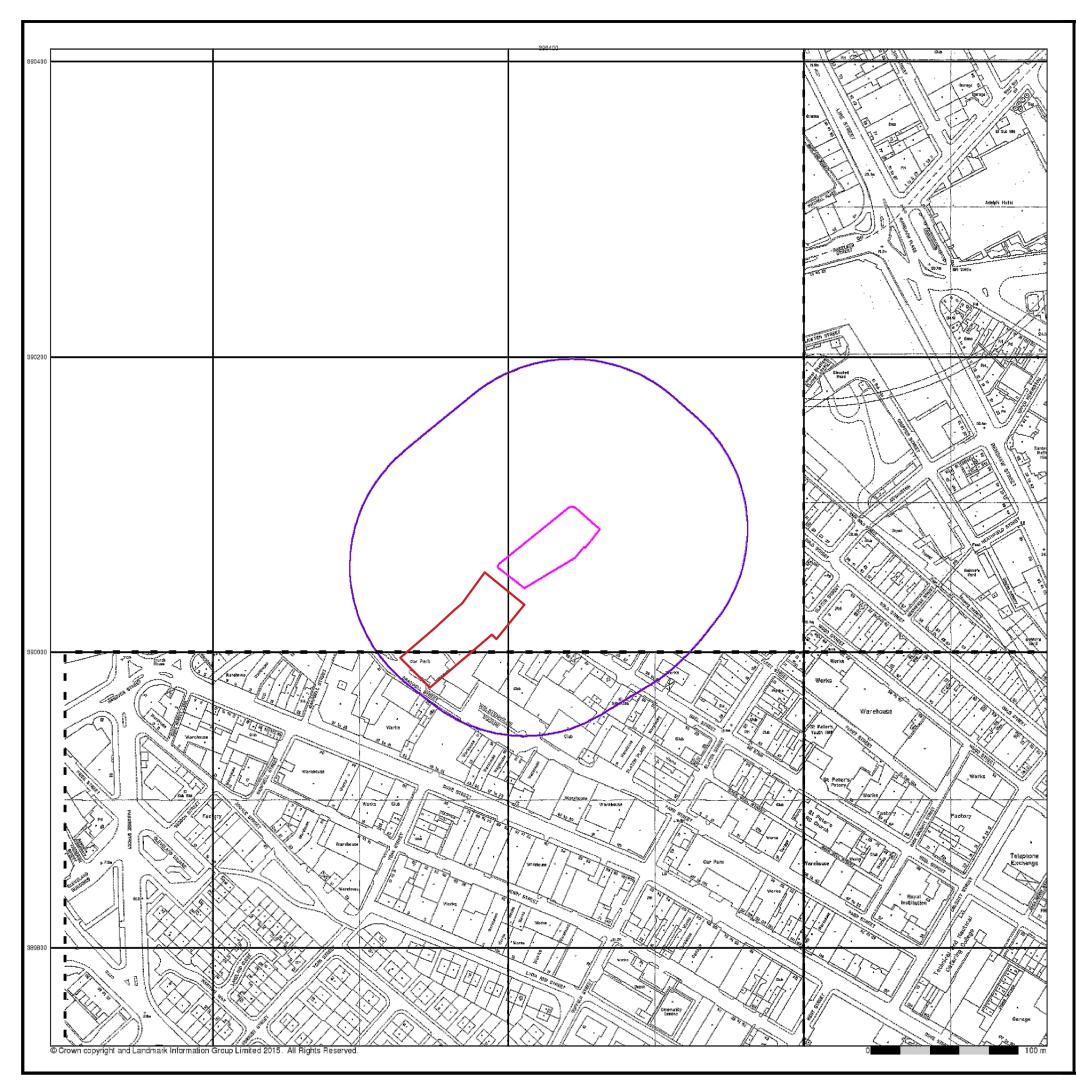
#### Site Details

18-24 Seel Street, LIVERPOOL, L1 4AU



0844 844 9952 0844 844 9951

A Landmark Information Group Service v50.0 01-Aug-2017 Page 22 of 26



# **Envirocheck®**

LANDMARK INFORMATION GROUP®

# Large-Scale National Grid Data Published 1996

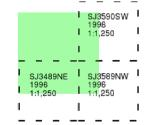
## Source map scale - 1:1,250

'Large Scale National Grid Data' superseded SIM cards (Ordnance Survey's 'Survey of Information on Microfilm') in 1992, and continued to be produced until 1999. These maps were the fore-runners of digital mapping and so provide detailed information on houses and roads, but tend to show less topographic features such as vegetation. These maps were produced at both 1:2,500 and 1:1,250 scales.

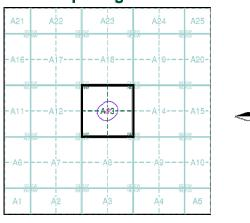
<u>Key</u>

Site Boundary

### Map Name(s) and Date(s)



### **Historical Map - Segment A13**



### Order Details

Order Number: 134329146\_1\_1
Customer Ref: 10/1065
National Grid Reference: 334830, 390070
Slice: A

Site Area (Ha): 0.18 Search Buffer (m): 100

#### Site Details

18-24 Seel Street, LIVERPOOL, L1 4AU



0844 844

0844 844 9952 0844 844 9951 www.envirocheck.co.u

A Landmark Information Group Service v50.0 01-Aug-2017 Page 25 of 26