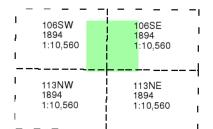


FAIRHURST

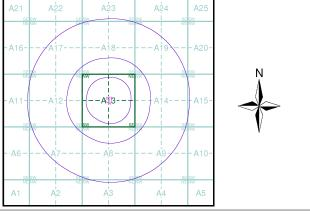
Lancashire And Furness Published 1894 Source map scale - 1:10,560

The historical maps shown were reproduced from maps predominantly held at the scale adopted for England, Wales and Scotland in the 1840's. In 1854 the 1:2,500 scale was adopted for mapping urban areas; these maps were used to update the 1:10,560 maps. The published date given therefore is often some years later than the surveyed date. Before 1938, all OS maps were based on the Cassini Projection, with independent surveys of a single county or group of counties, giving rise to significant inaccuracies in outlying areas. In the late 1940's, a Provisional Edition was produced, which updated the 1:10,560 mapping from a number of sources. The maps appear unfinished - with all military camps and other strategic sites removed. These maps were initially overprinted with the National Grid. In 1970, the first 1:10,000 maps were produced using the Transverse Mercator Projection. The revision process continued until recently, with new editions appearing every 10 years or so for urban areas.

Map Name(s) and Date(s)



Historical Map - Slice A



Order Details

Order Number: 119576323_1_1 Customer Ref: 118180 National Grid Reference: 336380, 390340

e:

Site Area (Ha): 0.51 Search Buffer (m): 1000

Site Details

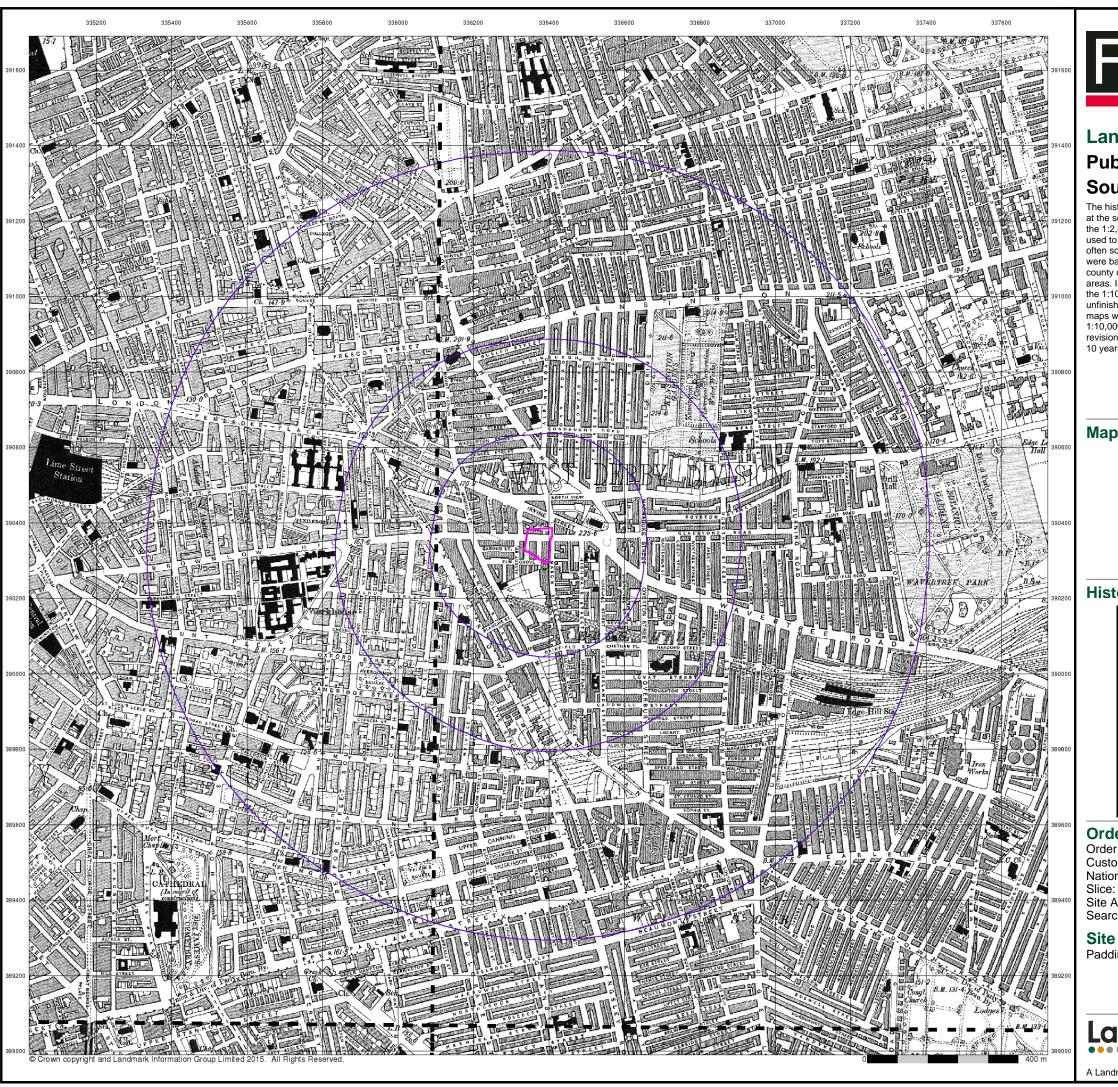
Paddington, Liverpool, L7 3RG

Landmark®

• • INFORMATION GROUP

Fel: 0844 844 9952 Fax: 0844 844 9951 Web: www.enviroched

A Landmark Information Group Service v50.0 29-Mar-2017 Page 5 of 19

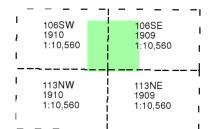


FAIRHURST

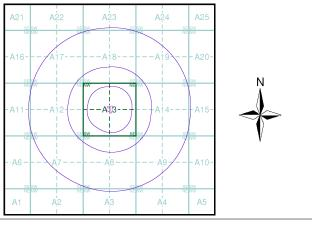
Lancashire And Furness Published 1909 - 1910 Source map scale - 1:10,560

The historical maps shown were reproduced from maps predominantly held at the scale adopted for England, Wales and Scotland in the 1840's. In 1854 the 1:2,500 scale was adopted for mapping urban areas; these maps were used to update the 1:10,560 maps. The published date given therefore is often some years later than the surveyed date. Before 1938, all OS maps were based on the Cassini Projection, with independent surveys of a single county or group of counties, giving rise to significant inaccuracies in outlying areas. In the late 1940's, a Provisional Edition was produced, which updated the 1:10,560 mapping from a number of sources. The maps appear unfinished - with all military camps and other strategic sites removed. These maps were initially overprinted with the National Grid. In 1970, the first 1:10,000 maps were produced using the Transverse Mercator Projection. The revision process continued until recently, with new editions appearing every 10 years or so for urban areas.

Map Name(s) and Date(s)



Historical Map - Slice A



Order Details

Order Number: 119576323_1_1 Customer Ref: 118180 National Grid Reference: 336380, 390340

Α

Site Area (Ha): 0.51 Search Buffer (m): 1000

Site Details

Paddington, Liverpool, L7 3RG

Landmark®

• • INFORMATION GROUP

Fel: 0844 844 9952 Fax: 0844 844 9951 Veb: www.enviroched

A Landmark Information Group Service v50.0 29-Mar-2017 Page 6 of 19